European Union Seventh Framework Programme IDEAS ERC Starting Grant



Ethio-SPaRe



Cultural Heritage of Christian Ethiopia:

Salvation, Preservation and Research



Third Mission

April-May 2011

Report

(by Denis Nosnitsin, with an Annex by Emmanuel Fritsch)





Hamburg University 2011

Ethio-Spare 3rd Field Research Trip (April-May 2011).

Public Report

Editorial note	1
Public Mission Report (D. Nosnitsin)	2
1. Däbrä Gälila/Däbrä Betel Koholo Qəddus Yohannəs Mätməq	2
2. Maryam Mäkan	6
3. ⁹ Andel Maryam	10
4. Soța Maryam	11
5. Dändära Mika ⁹ el	12
6. Bet Mäka ^ç Däbrä Sahəl Qəddus Mika [,] el <i>gädam</i> , Bet Mäka ^ç Gäbrä Mänfäs Qəddus	16
7. May ² Ab ² a Maryam	18
8. Qəddus Gäbrə ^ç el Hawaşi, ^ç Abrəqo Qəddəst Maryam	19
9. Gol ^c a Yoḥannəs Mäṭməq	20
10. Qəta Maryam	23
11. Harennät Maryam Gäbäzäyti	26
12. Qəddəst Maryam Kudo Hawwəs ^ç Addi Qiyahto	28
Quoted bibliography	30
Annex I. A Note on the Altars Found in the Rock-Church of Qata Maryam (E. Fritsch)	31
Bibliography	32

Editorial note

A consequent transcription commonly applied to Ethio-Semitic languages is used for the Ethiopian terms and names in the text below. Since the report is meant for broader public, the *apparatus* is limited only to the very essential information. For the indigenous terms or persons left here without explanation, additional data and references can be easily found in the *Encyclopaedia Aethiopica* (s. the bibliography below).

Public Mission Report (Denis Nosnitsin)

In the period 28.04.-01.06.2011 the team of the Ethio-Spare carried out its third field research season. Basing in ^cAddigrat, the team was focusing on the historical sites of the Gulä Mäkäda, Ganta Afäšum and ^cEndärta *wärädas*, and the area around the city of ^cAddigrat (East Təgray Zone). The team included of the members of the project from Hamburg University¹, representatives of the Təgray Culture and Tourism Agency (TCTA)², and members of the administration of the respective church administration offices³. Within five weeks of intensive work, the team was able to visit 17 sites⁴, some of them completely unknown before or difficult to access. The excellent cooperation of the TCTA and the local church administration enabled the team to score good results: it recorded a few hundreds of manuscripts and collected a lot of historical information about the sites. Below follow some brief observations on the churches and monasteries visited, and photos of the sites and the most remarkable manuscripts and objects. The full-scale evaluation of the results is being underway at the Hiob Ludolf Center for Ethiopian Studies in Hamburg. The digital copies of the collected materials can be consulted in the main office of the Təgray Culture and Tourism Agency (Mägäla) and in the Eastern Təgray Diocese (^cAddigrat). In the report below, all datings and conclusions should be considered as preliminary.

1. Däbrä Gälila/Däbrä Betel Koholo Qəddus Yohannəs Mätməq

The site is located in the surrounding of Mägäla and can be accessed through a road to the district May ³Anbäsa. After some 25 min drive, one has to leave the main road, go down and cross a stream. Located on a kind of rock platform and well-watered, the hamlet of Koholo⁵ is well visible from the road thanks to the groves of green trees and terraces covered by green bushes and grass, which make the place remarkable on the rocky and rugged landscape⁶. From the main road, at some distance from Koholo, the entire site can be seen: the round church, the rock-hewn deserted old church below, under the cliff; in front of the latter, a rocky hill with ruins on the top (fig. 1). At some distance, there is a small rectangular white church dedicated to Gäbrä Mänfäs Qəddus.

¹ Dr. Denis Nosnitsin, the principal investigator and head of the project, Dr. Stephane Ancel, Vitagrazia Pisani M.A. (research fellows).

² Mäsärät Haylä Səllase acted as field coordinator, and Haylay Täklay as field assistant; the head of the Agency Käbbädä ²Amarä Bälay acted as project coordinator.

³ Fəşşum Gäbru, the representative of the Eastern Təgray Diocese; *liqä mäzämməran* Kasa, *mälakä həywät* Täklay Gäbrä ²Ab, from the church offices of Wuqro and Ganta ²Afäšum, resp. The field work was opened and concluded by the coordinating meetings in the TCTA and the in the East Təgray Diocese with His Grace ²*abunä* Maqaryos.

⁴ It was possible also to collect, indirectly, information on two more sites. All in all, team worked with the collections of 14 sites. Below, the description of the main work follows which could be achieved during the field mission.

⁵ Variants of the name found in the manuscripts are: Kokolo, <u>Kok</u>olo, <u>Kok</u>walo etc.

⁶ As we were told by the people, local scribes produce their reed pens from the type of reed plants growing in Koholo.



Fig. 1. Koholo Yohannəs, general view



Fig. 2. Koholo Yohannes, old church

The upper church dedicated to Yoḥannəs Mäţməq (John the Baptist) is easily accessible. It is a recent round structure, with richly painted *mäqdäs*. The old church building was demolished some time ago, but the painted *mäqdas* structure was left intact, and new walls were constructed around it. The paintings, executed in the peculiar "monumental" style, have been attributed to the famous artist ²∃sţäzya (b. 1872, d. 1942)⁷. The compound of the church seems to have been somewhat wider in the past, with some old, half-destroyed graves still visible outside. The old rock-hewn church can be accessed from the foot of the platform through several narrow passes in the rock massif. Apparently, a natural cavity under the overhanging rock formation was deepened and widened, pillars were hewn from the stone, and the outer wall was constructed, with the wood-framed entrance door and windows. Now, the church is ruined. On the walls,

⁷ S. E. Balicka-Witakowska, in: EAE II, 387b-88a.

remains of the murals (17th cent.?) are still visible (figs. 2, 3). Below the church, there are holes and caves in the rock, said to have been former dwellings of the monks and their burials.

A ruined structure on the rocky hill in front of the rock-hewn church seems to have been rectangular in plan. Local people refer to it as the former "house(s) of the monks". Now, there is no monastic community in Koholo, only a few old nuns live at the church. A traditional school affiliated with the church is located in the hamlet, in the house compound of the only teacher, and is well attended by numerous disciples⁸.




Fig. 3. Koholo Yohannəs, old church

Fig. 4. Koholo Yoḥannəs, *Gädlä säma^ctat*

The site is said to have been a sanctuary already in "Orit" ("Old Testament") time, while the rock-church below is reported to have been founded by ²*abunä* ²Abrəham, or ²Abrəham of May ²Anbäsa⁹. His Vita (a 19th-cent. manuscript), otherwise hardly known, was found among the books of the church collection, and a *tabot* consecrated with his name is preserved in the church. An old (15th cent.?), magnificent manuscript of the *Gädlä Säma^ctat* ("Vitae of the Martyrs")

⁸ The teacher *yäneta* Kəfle is ca. 70 years old; a native of the area, he spent more than 20 years learning at different schools in Gondär and Gayənt; then he returned to his native place and now teaches the subjects from *nəbab* (reading) to *qəddase* (liturgy). During our visit, we observed how carefully the teacher was following what his pupils were singing and reading. The diligence and concentration of the students was remarkable. The teacher told us that the learning process greatly changed in the recent years since printed books are extensively used today as support for learning process. Before, when he was a student, much more was memorized from mouth to mouth, because written texts were less accessible.

⁹ Apparently, he is identical to "[?]Abrəham of Qata" in Kinefe-Rigb Zelleke 1975:61; Qata is the area around Koholo, which includes also May [?]Anbäsa.

mentions a certain ²*abunä* ²Abrəham "son of ²*abunä* Samu²el" in the supplication formulas and the colophon (fig. 4). It is not clear yet, if the record indeed refers to the founder of the church¹⁰. Later, during the conversations with the priests, the figure of *balgäda däggač* Hadgä ²Anbäsa came out; the ruins on the hill were said to have been his residence (cp. above). However, the local people were not conclusive as to in what way Hadgä ²Anbäsa was linked to the church of Koholo¹¹.




Fig. 5. Koholo Yoḥannəs, document in the Four Gospel book

The church collection of Koholo is extensive and contains a number of interesting and old manuscripts, among them a 15^{th} cent. Pentateuch, three Four Gospel books dating back to different periods, and a fairly large number of Psalters (14), the feature probably referring to the presence of a substantial monastic community at Koholo, at least in the 18^{th} or early 19^{th} cent. One of the Four Gospel books of the church, a 15^{th} -cent. manuscript, includes a document which seems to be a register of land parcels allocated as g^{w} *elt*-land to different individuals (local lords?), a bizarre, hardly understandable text, with no indication as to by whom it was issued (fig. 5). As in some other places around Mägäla, at Koholo the (indirect) influence of the ²Ewostatean movement is proven by the veneration of ²*abunä* ²Ananya, the presence of his *tabot* and a 19^{th} -

¹⁰ Initially, the local priests told that the church was founded by ²Abrəham of Däbrä Şəyon (cp. Kinefe-Rigb Zelleke 1975:60-61, no. 5); however, later it became clear that the information was wrong, basing, most probably, on the misunderstanding of the colophon (s. fig. 4, col. rb).

¹¹ As in other places, the paintings of the *mäqdäs* were used by the local people for enquiring about the history of the church, interpreting it and explaining to the visitors. Hadgä ²Anbäsa was supposed to be an equestrian figure depicted on the wall of the *maqdäs*; however, the ink of the caption was degraded, and the name was hardly readable (only the first part could be assumed, written evidently as ^cAdgä). The historical identity of the character remains unclear. He is unlikely identical to Hadgä ²Anbäsa of Hamasen (b. ca. 1854, d. ca. 1891, though the chronology is not contradictive; s. W. Smidt, in: EAE II, 960b). Further on, one of the figures depicted on the *mäqdäs* was said to be ²*pččäge* Gäbrä Giyorgis (?); and another one *pappas* (Metropolitan) Petros (s. Shiferaw Bekele in: EAE IV, 141a-142a); the group of ecclesiastics receiving *ras* ²Alula (²∃ngəda) was said to be the priests of Koholo.

cent. manuscript of his Vita (fig. 6)¹². According to his Vita, ²*abunä* ²Ananya was buried in Qata¹³. The study of the rich collection of Koholo will definitely require a lot of time. With all probability, Koholo was one of the most significant religious and cultural centres of the region in the premodern time; but no references or hints to the site have been retrieved so far, either in the sources or in the secondary literature.




Fig. 6. Koholo Yohannəs, Gädlä 'Ananya

2. Maryam Mäkan

The site Maryam Mäkan is located on the western outskirt of ^cAddigrat¹⁴. The site has two rectangular churches: the first is massive and recent; the second one, some 300m far, is somewhat older. The recent church stands on the open spot, close to the houses of the people. The old church is located under the cliff. Above the church, a cave or cavern is visible in the rock, at some 15m height, closed off by a stone wall with wood-framed windows; a doorway is visible only from the right side (figs. 7, 8). According to the local priest, it is the former church, now inaccessible and deserted. No information concerning the founder of Maryam Mäkan and its foundation time was available. A brass cross was shown as the proof that the church was founded by King ^cAmdä Şəyon I (1314-1348), but the cross, though of fine quality and indeed bearing this name (fig. 9; standing figure to the left form the shaft of the cross), was of definitely later time.

The manuscript collection of the church, though not extensive, is of considerable interest. The "Golden Gospel" book of the church (late 17th - early 18th cent.) mentions Mäzgäbä Śəllase in the headings and the colophon (fig. 10), proving, as in other places, the influence of the Gundä Gunde monastery¹⁵. Among other books, the church collection has a fine manuscript of the

¹² Both ²*abunä* ²Abrəham and ²*abunä* ²Ewosţatewos are depicted on one of the *mäqdäs* walls of the church.

¹³ A place called Za²ta. Cp. Pearce 1831, vol. 1, 133-37, where the traveller describes rituals and liturgy at the place where ²*abunä* ²Ananya was reportedly killed, somewhere not far from Mägälä, in Gämbäla (unfortunately, it is difficult to figure out the exact location, but it must be not far from Koholo).

¹⁴ Some 400m far from a church dedicated to Zä-Mika²el ²Arägawi.

¹⁵ The postscript to the Gospel of John contains the name of the scribe (col. ra): Zä-Mänfäs Qəddus. The colophon, despite the place names partly washed out and secondary additions made by recent hand, still hints to the origin of the codex, reading: "This is the book of {Däbrä Maryam Mäkan} that came from the land of [Kaswa], with our father Mäzgäbä Śəllase".

Gəbrä həmamat (the Book of the Rite for Passion Week), possibly originating from the same period as the Gospel book. Besides, there are remains of an old, 15th-cent. *Gəbrä hawaryat* (the apocryphal Vitae of the Apostles), with the name of a certain Särşä Dəngəl added in *subscriptios* by a secondary hand (fig. 11a). The main handwriting appears be one of the finest pre-Gondärine writing styles observed in East Təgray, with harmonious, well balanced and finely rounded letters (cp. fig. 11b). Among other books, the collection possesses a 18th-cent. (?) illuminated manuscript of the *Dərsanä Mädhane* ^c*Aläm* ("Homily of the Saviour of the World"; s. fig. 12)¹⁶; one more manuscript of the collection with the Vita of Gäbrä Mänfäs Qəddus can be attributed to the same scribe.



Fig. 7. Maryam Mäkan, general view



Fig. 8. Maryam Mäkan, old church

¹⁶ Usually, the *Dərsanä Mädhane* ^c*Aläm* is not illuminated.



Fig. 9. Maryam Mäkan, processional cross



Fig. 11b. Maryam Mä<u>k</u>an, *Gädlä hawaryat*, handwriting



Fig. 10. Maryam Mäkan, Four Gospel book



Fig. 11. Maryam Mäkan, Gädlä hawaryat



Fig. 12. Maryam Mäkan, Dersanä Mädhane ^cAläm

3. [?]Andel Maryam

The church of [?]Andel Maryam is located near the asphalt road to Aksum, on the picturesque spot situated half way to Kəsad [°]Aläqwa (on the crest of the mountain), from which the entire [°]Addigrat can be overlooked. [?]Andel Maryam is considered *gäţär* (small church, or "chapel"). In fact, there are two churches at the site. A large, recently built rectangular church standing just below the road hides the older, small round church (fig. 13). Local people say that [?]Andel Maryam was established in the time of King Zär[?]a Ya[°]qob (1434-1468), but no immediate proof for this dating could be found. Unexpectedly, the collection yielded a few interesting books: a fine late 17th-cent. "Golden Gospel" with an extensive theological treatise occupying spare folia throughout the manuscript (fig. 14)¹⁷; a 17th-cent. (?) fine hymnody manuscript (an opening with crude notes on verso-side, s. fig. 15); a recent copy of the Vita of [?]abunä [?]∃sţifanos of Gundä Gunde¹⁸.



Fig. 13. ⁹Andel Maryam, old church



Fig. 14. ⁹Andel Maryam, Four Gospel book

¹⁷ Unusually, there were running titles throughout the manuscript.

¹⁸ According to a document from the *Liber Axumae*, ^{$?}Andel was give as <math>g^{w}$ *it* to the monastery of Gundä Gunde, apparently by *däğazmač* Säbagadis (s. Conti Rossini 1909:62, no. 88).</sup>



Fig. 15. ⁹Andel Maryam, hymnody manuscript

4. Sota Maryam

Soța Maryam is one of the remote churches of Ganta Afăšum, located north from the main road ^cAddigrat – ²Aksum. The entire area around Soța can be entered through a few slanted and very rugged side roads, leading down from the pass of Qəsad Aläq^wa.

According to local tradition, the church was founded in the time of King Zär²a Ya^cqob (1434-68). There was no immediate proof for this claim; the oldest books of the library, including the Four Gospel manuscript, originated from the Gondärine time (18th cent.). The church collection has two fine Missals: one dating back to the time of King Täklä Haymanot (II) and Metropolitan Yosab (II), i.e. 1769-70 (fig. 16), and another one probably originating from the first half of the 18th cent. Remarkably, local people have in private possession quite a number of manuscripts and protective scrolls; the manuscripts were chiefly small-size codices meant for private use, such as a (18th-cent.?) collection of *mälkə*²-hymns (fig. 17), or the Amharic theological treatise ²Amməstu ²a^cmadä məśțir ("Five Pillars of Mystery"; fig. 18)¹⁹.



Fig. 16. Sota Maryam, Missal

¹⁹ The end of the "Mystery of the Baptism", the beginning of the "Mystery of the Eucharist". On the treatise ²*Amməstu* ²*a*^c*madä məśțir*, s. V. Böll, in: EAE I, 248.



Fig. 17. Sota Maryam, collection of mälka?-hymns

እደ. ዓና በሳ- ም ፡ ክፋና፡በ 338 UP 7: 3. 4 904 7. . V.A ካ: ለመቀ ፡ በስነፃ ን ነታ ቶ \$\$ \$\$ M TO # 7 : 03: 1.40 @ : Pq + : \$ \$ 9 002 + 0 .: ት : አባት : እናት : ሣቀን ፡ ይ 338:1:10 : TOMML: %-on : SAA :: wine 11-9: ጥመቀት።ይህ።ነው። 🔅 10 8 X + h: 33% - 100-1. 如件的人; 季公月7:39 A- :Phchty3:08.02. 影开:10:1. A: 2: 2: nch+193:44-6-8744: ንስራኤል-ክማብጽ:ሊያ M.Y. AC + A Tho 2h .h ወጻቸው።በ፲ሮቀን፡በሚ S 15- 7- 90: no. vo. hc +. 24.2. Ka97 m. Ptp PG:1110: 580715-7-701 01.202. AX . 93:01 . 12 @8-07-73:0007-0mg ት አክብሩት ብለቸው : 2. hFZ-, \$700: hg .: የክግሩ-ታል: ለያስተር አ AC P. Pla: no : h +R:

Fig. 18. Soța Maryam, [?]Amməstu [?]a^çmadä məśțir

5. Dändära Mika⁹el

Dändära Mika⁹el is a big new rectangular church, located not far from Soța in another hardly accessible corner of Ganta Afăšum. A small, half-ruined round building of the old church still stands in the church yard nearby.




Fig. 19. Dändära Mika⁹el, Four Gospel book, Canon tables

0በአንተ ከብከብ ፡ዘታ ዮሙ በአንተዝስደደ አማካዮራብ። 18PM 30300 + 90 2 7:00 በእንተ:ኒቶደመስ» カカンタロ: 8. アンハアカン: シア: 8219HZ: 04:11A:09:00 0 በ እንተ ፕ ም ቀተ ፕ ሕ ር ቶመ ሰንንተመንኮዕስምራዊት» かで、アファロングアアカンイチック 2 በ ንን ተ ወ ልዳ ስ ብ አ . አ ብ ደታ ም. の中ドアデナ:尼次四午:1のナ:ガガル 20737.0097-0-800.000 890:76(中每:17:1:)71999: 6700+:4827:149912:03年:50 1 375 D 290 + 10 Pasty: おも、アアナチ:オ34101: 日本: በስንተ ማማወስ ካጠስት ወደቲ 1 በ ከ 3 ተ ዝ ከመ ሐ ሬ. ዲስ ባስር 3 1157:200 57:11+ 91G1%CP የበ ከንተ ከንኔ መስሲት ዘኝድታ። のゆ:ハチン:カック:タるこか:93 TENA 3 THAD S .. + OAK +:P2+:200:4004: m195 IPAN 34 ክሬክዘር። እነ ዕዋረታ። カキ:チアガ:の先中与:のあのち:アの 77:四年九:四日アデマ:スラ中分: 10 በ እንተ እንተ ቀብ አቶ ለንግዚ CONT HOU BAER -NC43:000 714:09CD00:000 れち、为りたう:四の分気:ののうえの; 120734 0900 いりオナキ・ネカナ・四のタカ、カオハ! みモキ、テカ いろうち、カルキ、カル やう 110777.7087. 70987. 7024 ITD እንተ ዘከመ . ሐበ.አር ዴኒሁ 9日十:四三:339977:570方 መ በ እንተ አራ ቅለ መስማዚአን። のいのいりもいりのでにたてりいの ሽበሽንተስከሰተ እው ጋሁ ለእ いりに:ホッカ:オリの干:チックリ:カタ ስሮ አስተ ነባር አማውን ዓለጅ 11:9 2+3:7 17 f; PO 17: 312 * * * ሐንስ:: 1:37C: P++ 00 m: 339 09: 4 4 C. の分子に「「「ゆキ、レクタランスカガ こそれかち:テゴカナ:ひみにいれ 「たの;」の+:75:4の中争! NIVY ETHIO-SPARE

Fig. 20 Dändära Mika²el, "The Law of the Children of Gilawazgi" The people of Dändära call themselves "the children of Gilawazgi". As it was explained to us, Gilawazgi means *nay*²*əgzi*² *fätawi*²⁰, i.e. "the servant, associate of God". Gilawazgi is considered the founder of the church. A 57-year-old peasant told us that he was a descendant of Gilawazgi in the 18th-generation; Gilawazgi's father was ²∃stifanos G^wäl^ca, his mother was Täkkaza. Täkkaza's father was *šum* ^cagame Däbrä Şəyon, who in turn was a descendant of Degäna²¹.

The manuscript collection of Dändära is quite modest. The "Golden Gospel" manuscript is a fine sample of the second half of the 19th cent. scribal art (s. a fragment of the Canon tables, fig. 19). It contains an Amharic *additio* with the title "The Law of the Children of Gilawazgi" (fig. 20) which is a short summary of customary law mostly concerning the remuneration for the service in the church of Dändära, written down in 1924 A.M. It turned out that, like in Sota Maryam, a remarkable number of manuscripts and protective scrolls are in private possession of local people²². Among them, there was an elegant (19th-cent.?) manuscript of the ²*Amməstu* ²*a*^c*madä məśţir* ("Five Pillars of Mystery", figs. 21a, 21b)²³, which appears to be widely spread in the region; a late 19th-cent. (?) manuscript containing a collection of Marian prayers (fig. 23). All those books are of small size (an additional indication that they were primarily intended for the private use), carefully written and bound, usually in good condition. The reason for a remarkable number of books in private hands at Dändära is not quite clear; an explanation proposed by the local people – "learned people used to come from Gondär hitherto" – did not sound very convincing, though it could not be immediately confirmed or dismissed.

וא עול ואין אין אין FA: \$ 7:2 00: \$ PA: \$ P1: እንዘ፡ይኢት ት፡እንይለ፡ለና 18 10 :0 27 12:5 1 ます:のたすら うれ:内トキ: F.M. T.A. OD F R. CO.H A: COL + D- 1+: \$4 U: \$ 79 1: 3. ART RH: C+ 2HH: AXHON **ንዳለ። አንዲህ መ፡አያለ**፡ 2 1:0 1.8 2 + : 2 00 : 1 3 80: ሆሉ: በ አመት: ምረ:ወ M. n + : * 00 m: n + 1 D :n ヤア:ハネのルスち:四十: mac:xxc:t.fmm:4 א מם אי: א שר א: אם א חב 14:0. 4:x mm: 1+1 2:13 J 4: 法 方 为: 比 2: @:nond h:h fmm: hain on Hanapin mm: 312:23 2 4 00:0. レイジアハ:カウのネキ:

Fig. 21a. Dändära Mika⁹el, ⁹Amməstu ⁹a⁶madä məstir

²⁰ The full, un-contracted form of the name is Gilawa ²∃gzi²abəḥer (for Tgn. *gilawa* "servant", s. Kane 2000:2218b).

²¹ *Ras* Degana might have lived in the 14th cent.; he is considered to have been the founder of the ruling lineage of Šire (s. D.Nosnitsin, in: EAE IV, 671b; Raineri 1986:46f.).

²² It was not the case in many other places, despite the substantial numbers of books in the church libraries.

²³ Figs. 21a and fig. 21b show the explicit of the second part, "Mystery of the Incarnation" and the incipit of the third part, "Mystery of the Baptism", resp. In this codex, all five parts of the work are executed by different scribes.



Fig. 21b. Dändära Mika⁹el, ⁹Amməstu ⁹a⁶madä məśtir

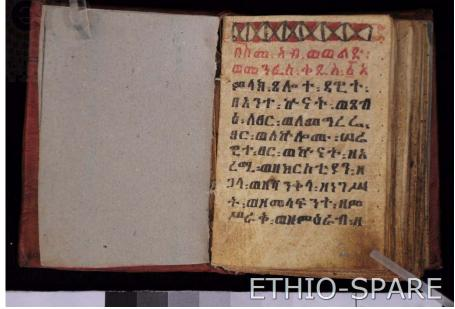


Fig. 22 Dändära Mika⁹el, Mäftehe seray



Fig. 23 Dändära Mika⁹el, collection of Marian prayers

6. Bet Mä<u>k</u>a^ç Däbrä Sahəl Qəddus Mika²el *gädam*, Bet Mä<u>k</u>a^ç Gäbrä Mänfäs Qəddus

The locality Bet Mä<u>k</u>a^c is the site of the church Däbrä Sahəl Qəddus Mika²el and the chapel dedicated to Gäbrä Mänfäs Qəddus, associated with the church. Qəddus Mika²el Bet Mä<u>k</u>a^c is formally still considered *gädam*. Both are located at the outskirts of ^cAddigrat, but soon will be encircled by the ever extending urban area; the church of Mika²el stands somewhat close to the asphalt road to ²Aksum, the chapel is located behind the church, and is not visible from the road²⁴.

$\label{eq:started} \begin{array}{c} nt & nt $	<text></text>
900 man: 00 1 - 11 - 10 - 31	wongusting your should be
	ETHIO-SPARE

Fig. 24 Bet Mäka^c, Four Gospel book



Fig. 25 Bet Mäka^ç, Dərsanä Mika^çel

The manuscript collection of the churches turned out to be extensive. Among the remarkable manuscripts, the church possesses a very fine, late 16th-cent. (?) "Golden Gospel" book, written by a well-trained hand, with typically thin, broadly spaced letters (fig. 24)²⁵; *Synaxarion* and *Haymanotä* [?]*abäw* manuscripts of the Gondärine time; richly illuminated early 19th-cent.

²⁴ Bet Mä<u>k</u>a^c occurs in the so-called *Mäṣḥafä ²Aksum* (Conti Rossini 1909:12, 54f., no. 73 [text]; the context in the first document is unclear; and there are probably more than one place called by the name in Təgray); it should not be confused with the church referred to in Sauter 1976, no. 1108.

²⁵ As in quite a number of similar cases, unfortunately, the name of the original commissioner was carefully erased and could not be retrieved. The last donor's name, ²*abunä* Särdä ²Arägawi (cp. the donation note on the verso-side), was written over erasures by a recent (19th- or even 20th-cent.?) hand.

Dersanä Mika²el ("Homily of St. Michael", with some unfinished miniatures though, figs. 25, 26)²⁶, being so far the only codex found by the project team with inner sides of the wooden covers painted (figs. 27, 28)²⁷; a 19th-cent. Missal, with a peculiar representation of Eucharistic bread as traditional map (fig. 29)²⁸.



Fig. 26 Bet Mäka^ç, *Dərsanä Mika[?]el*



Fig. 27, Fig. 28 Bet Mäkar, Dersanä Mikarel, wooden covers

²⁶ Two female donors are mentioned in the supplication formulas: Fəqərtä Täklä Haymanot and ^ç∃setä Täklä Haymanot (s. also fig. 26).

²⁷ The pictures are painted on linen which is glued to the wooden surfaces (front cover, unfortunately broken, with very worn representation of the *Percussio capitis*; back cover with the Crucifixion).

²⁸ With King Sahlä Dəngəl (one of the "puppet kings" of the "Time of the Princes", who ruled in 1830-50s, s. D. Crummey, in: EAE IV, 464) mentioned in the "supplication for the king" and elsewhere.




Fig. 29 Bet Mäka^c, Missal

Local tradition says that the church was founded under King Na^cod (r. 1494-1508). A monastery (*gädam*) was established under King Yoḥannəs IV, and "renewed" under *ras* Śəyyum Mängäša (the governor of Təgray in 1941-60) who also re-built the church. The monastic community, however, declined some time after the 1974 revolution. Recently, the construction of a new church building has been sponsored by a rich donor.

7. May [°]Ab[°]a Maryam

The site of May Ab² (or May Ba²)²⁹ is located on the outskirts of ^cAddigrat, behind the city's zonal hospital. It is in fact the site of (at least) two churches, situated on the slopes of the mountains around the green plain of May ²Ab²: that of St. Mary, rectangular, recent; the old cave church dedicated to Prophet Simon (Səm^con), located some 2-3km far³⁰. The old church is deserted. Not much information on the history of the site was available, except the claim that the cave church was founded in the time of King Sä^caldoba; the oldest book of the church (Vita and Miracles of St. George of Lydda) can be dated back to the late 17th - early 18th cent.

²⁹ The place name appears among the charters of the *Liber Axumae* (though the identification is not quite certain): cp. Mayä ²Ab^ca, Conti Rossini 1909:40, I.18 (no. 44) as a g^{w} *elt* of Däbrä Bänk^wäl in a charter issued by King Ləbnä Dəngəl; in another document, issued by King Gälawdewos, confirms Mayä ²Ab^ca as g^{w} *elt* of Däbrä Bizän, ibid. 43, I.2 (no. 50).

³⁰ Perhaps identical to the church of "Semoon" (Plant 1974:34), only mentioned and with no entry in the book, since the site was not visited by R. Plant. The place name "Adi Kabriel" mentioned by R. Plant as locality of the "Semoon" church, however, was not recalled by the local people. One cannot exclude confusion with another cave-church described by R. Plant, "Samuel Mayaba" (which was not mentioned during our visit to May ²Ab^ca), with a place description fitting in fact for Səm^con May ²Ab²a (Plant 1974:169, no. 101).




Fig. 30 May ⁹Ab⁹a, land charter in the Four Gospel book

The Gospel Book of May [?]Ab[?]a Maryam probably dates back to the late 18th or first half of the 19th cent.; among the *additiones*, it contains a document which appears to be a (reworked?) copy of an old land charter of May [?]Ab[?]a (fig. 30). The document recounts that the church was built by a certain [?]Akhadom, and enumerates its g^{w} *elt*-lands. Indeed, it might mean early 15th-cent. ruler of [°]Agamä³¹, but the document is inscribed into the Gospel by a much later (late 19th - early 20th-cent.) hand, and, in its form and style, does not really resemble the authentic old charters. At least two more manuscripts of the collection (a *Dersanä Mika[?]el* and a Missal) appeared to have been copied by the same scribe, whose handwriting was otherwise observed as a different place (s. Gol[°]a Yohannes, below). Among the other books of the collection, there is a very recent manuscript with a Vita and Miracles of St. Simon, who is vividly venerated in the area³².

8. Qəddus Gäbrə[?]el Hawaşi, [?]Abrəqo Qəddəst Maryam

The collections of two more churches from the area of Märgahaya, Hawaşi Gäbrə[?]el and Abrəqo Maryam, were investigated, though the sites, remote and difficult to access, could not be visited. The collections are small. The oldest book of the church Gäbrə[?]el Hawaşi is a manuscript of the *Mäşḥafä gənzät* ('The Book of the Funeral Ritual'), with the names of King Iyo[?]as (r. 1755-69) and Metropolitan Marqos mentioned; a few protective scrolls have been also recorded (figs. 31a, 31b). The church of [?]Abrəqo Maryam yielded a few interesting manuscripts, among them an 18th cent. Missal; a relatively old (19th-cent.?) protective scroll (fig. 32) in private possession; a 19th-cent. small, elegant codex of unusual format³³, containing a collection of protective texts (*Təmhərtä*

³¹ S. Tsegay Berhe, in: EAE I, 166b.

³² The *tabot* of St. Simon is one of the seven *tabot*s kept in the church. The saint is the "Holy Simon" from Lk. 2, in May ²Ab²a referred to as "Prophet Simon", in the same way as he is styled in the Vita (*näbiy* Səm^con). The Ms. contains a lengthy text, separated into monthly readings, containing such parts as: "Prophecy of Simon", "Vision of Simon", "Miracles of Simon", "Covenant of Simon". It seems that the narrative concerns not only the Biblical story, but also the church of May ²Ab²a. No references to any similar work has been found so far in the literature devoted to the apocryphal literature in Ethiopic (cp., e.g., Piovanelli 1993, etc.).

³³ 12 (L) x 5,5 (W) x 3,5 (T).

həbu[?]at, *Säyfä śəllase*, etc.) and *[?]asmat*-prayers as marginal notes, neatly decorated with a devotional picture of foreign origin (figs.33a, 33b).



Fig. 31ab Gäbrə⁹el Hawaşi, magic scroll

Fig. 32 ⁹Abrəqo Maryam, magic scroll



Fig. 33ab ⁹Abrəqo Maryam, collection of protective texts

9. Gol^ça Yoḥannəs Mäṭməq

The church of Gol^ca Yoḥannəs Mäţməq (dedicated to John the Baptist) stands on a steep slope above the Italian military cemetery, near the large Catholic installation of the Silesians of Don Bosco³⁴. There is a *şäbäl*-source in a grove in the vicinity of the church, regularly attended by many people. The church building is recent, rectangular. The priest did not know anything about the foundation of the church, except that it is old; he reported that there had been another church on the site which was destroyed in the time of *däğğazmač* Säbagadis, and its *tabot* was taken to Gundä Gunde.

³⁴ The church is not mentioned in the article about the locality, s. K. O'Mahoney, in: EAE II, 938.

ሮ ብዓምኒ፡ወለደ፡አብያሃ×ወአብያኒ፡ መለደ፡አስፍሃ፤መአስፍኒ፡መለደ፡አ ×ወኢዮሳፍ ጥኒ፡ወለደ፡ኢ ዮስፍጥ ዮራምዓ። መአ ዮራምኒ፡ መለደ፡አካ ዝይስኝ።መአካዝይስኒ፡መለደ፡ኢዮ አስዓ። መኢዮ አስኒ፡ ወለደ፡አ ሚስ ያስሣ። ወአ ሚስያስኒ፡ ወለደ፡ ይዝያ ╢Ϯ**ℴ**ምℙ፧አዛርᡛᠮ╫ӏ℗ⅇ⅁⅁℞ℇ

Fig. 34 Gol^ca Yohannəs, Four Gospel book




Fig. 35 Gol^ca Yoḥannəs, Four Gospel book, Canon tables

The collection of the church, exceptionally well kept, includes a number of interesting books. The "Golden Gospel" of the church, though not illuminated, is a sample of the fine scribal art from the second half of the 18th cent. (s. the incipit page of Matthew, fig. 34; cp. a fragment of the Canon Tables, executed by a different, less skilled scribe, fig. 35), with up to ten additional notes. One of the copies of the *Dersanä Mika*²*el* ("Homily of St. Michael") possessed by the church is a composite manuscript, of which the first quire, containing "Introduction" (fig. 36), was

produced around the middle of the 19th cent. by the same scribe who copied the *Dərsanä Mika*²*el* for May ³Ab³ Maryam (s. above)³⁵. The second hand observed in the *Dərsanä Mika*²*el* of Gol^ca Yoḥannəs, which produced the major part of the text, is of somewhat earlier time (fig. 37). Among other books, the church possesses a complex, 18th - 19th-cent. manuscript containing hagiographic texts devoted to John the Baptist (fig. 38) and a 19th-cent. collection of protective prayers *Mäftəḥe śəray* ("Loosening of the Spell"), with a design of rare type (fig. 39; symbolizing Trinity?).



Fig. 36, Fig. 37. Gol^ca Yoḥannəs, *Dərsanä Mika[?]el*

³⁵ In the context of the local scribal art, the handwriting of this scribe appears remarkable. It is characterized by a conspicuous tendency to small, broadly spaced letters; the strokes are thick, the contrast between the thick and thin elements of the letters is not articulated.

7.0.18Ch 90%:00 23 n 11: 1.05 ChO K-AD CA 8: hc \$ 90 h % 4 00-0% 023 00 32.64 8 % A 00 + 00 C 1 1 0 % 02 7 A 554041 748 m: 18 m: H+ m.V E :: A. 2. 8'0-70A8 ።በሬዮኤት፡ኑጣ በ፡መራሁ ተ፡ የወ h7: 2.7C% 2-7 :: 0 main +++ H \$ 1 m-00 Ad C. & d. dit 1:20-5:40 52060-19411-8 h+: 2 90 000 109 States 11 A: DENED CHINA T c & P h: 7 & 90: 00 80 \$: 00 \$1 -0 GA AL O 1. 7.7.7 8 the second m++++:2934 m41414:004 H++ : ++ 1445. 2.-11:11- 900-11 64 1: h G. 4 900% 1. 4 B 2 7: 17.09 012749400 5h4. U:41900% WAR -AH 904 4:0 C 11 4:4G 如 11.4.4.4. 5: Mm. 67-63 Sec.2 0 9,000 104HAS 8:0.WA 10490.40 A GATU: hore 1 1: 90 7 :: 01 4. 90 :: 06000 + \$ 90 44 19 C Rate V HO-hERdina h:P.A. 3 h: 00 993 TH. K-nt Chasha mag to C: 24 4- 90 \$:85 man21 SEV: Add S: 8th

Fig. 38 Gol^ca Yohannes, collection of texts devoted to John the Baptist

<text></text>	Α κ α α τ κ τ τ ά κ α σ τ κ τ τ ά κ α σ τ κ τ τ τ α σ τ π τ τ τ τ τ ά τ σ τ τ τ τ τ τ τ τ α σ τ τ τ τ τ τ τ τ τ τ τ α σ τ τ τ τ τ τ τ τ τ τ τ α σ τ τ τ τ τ τ τ τ τ τ τ τ τ τ τ τ τ τ
	ETHIO-SPARE

Fig. 39 Gol^ca Yoḥannəs, Mäftəḥe śəray

10. Qəta Maryam

To reach the site, one has to drive on the asphalt road ^cAddigrat – [?]Aksum, turn left ca. 1 km before the town of Bəzät and continue some 15-20 min on the rugged side road leading into a valley between the hills (until the local "educational centre"). Then one walks on the path upwards and descends into the gorge of river Qəta. The site of the church can be reached after ca. one hour of difficult walk³⁶.

³⁶ All in all, the way between the main road and the church is ca. 15 km long. There are no dwellings in the vicinity of the church; during the day, the people (including the church servants) usually go to their works and cannot be quickly found and called back. Therefore, it is advisable to arrange a visit in advance.

The manuscript collection of Qəta Maryam was very modest, but the church itself turned out to be impressive. It is a rock-hewn church, somewhat difficult to identify as such from the outside because of the new porch looking like a common rectangular church building (fig. 40).



Fig. 40 Qəta Maryam

Apparently, Qəta Maryam does not feature in any published register of the rock-hewn churches and seems to have been completely unknown. The interior of the church consists of two chambers. The one, commonly accessible nave, has four massive, rough columns, and can be entered through an entrance. Under one of the columns, there is a pit some 2m deep, obviously a former burial, now empty and covered with a wooden board (once used as door). The priest stressed that the pit was the former "pass of *?abba* Sälama which leads to *?*Aksum". Another similar pit, a shallow one (a former burial of a child?), is to the right from the entrance.

The second chamber is used as the sanctuary; it can be entered from the nave through a semi-circular pass in the rock and a door in the rock wall. A *mänbärä tabot* is installed in the middle; some old liturgical devices are also kept there; a look inside was only possible from the doorway (however, cp. some conclusion and observations in <u>Annex I</u> by E. Fritsch). The sanctuary is separated from the porch by a wall with a door which is not used and remains blocked from inside. Local tradition claims that the church was founded by Kings ²Abrəha and ²Aşbəha; but no other hints to the time of the foundation were found, except an iron cross of the ancient (14th cent.?) design. Besides, two old, broken *nägarit* drums lying in the pass leading towards the *mäqdäs* were said to have been "drums of King Dawit (II)".

The church is remarkable thanks to its wall paintings. All of them are executed *a secco*, apparently by different painters. An inscription under the picture of St. Theodore (probably Theodore the Stratelates; here the name spelled as Tiyodros; fig. 41) reveals the name of the person who commissioned the painting, a certain Fanu⁹el³⁷. Among the others paintings, there are: the Four Evangelists (?; one on the wall to the left), the Devil and an equestrian figure with the cross in the hand, in front of the main (fig. 42); the Virgin with Child and Angels, King David playing the harp, on the wall next to the pass leading to the sanctuary (fig. 43); next to the entrance into the sanctuary, John the Baptist (fig. 44)³⁸.

³⁷ The depiction of the donor to whom the inscription refers, which was below the equestrian figure, is to the most part destroyed. The inscription reads: "And (as for) the painting, it is me, Fanu⁹el, who caused it be painted. Do not forget (to recite) for me *Pater Noster*, and (you), head of the priests ... [?]".

³⁸ The inscription above is practically invisible (and could be read only after the picture was drastically processed), but the name can still be assumed with a degree of certainty: {sə^cəlä qəddus} Yoḥannəs





Figs 41-44. Qəta Maryam, wall paintings: St. Theodore (up left); John the Baptist (up right); Evangelists (bottom left); Virgin with Child, Archangels, King David (bottom right)

Mäţməq. The inscription is probably not contemporary with the painting. It was written, unusually, with blue paint, now absolutely bleached; it ends with a section divider frequently used in the manuscripts: two nine-dot asterisks connected with two lines. Also the color distribution partly resembles the one employed in the texts written on parchment: four dots and connecting lines are executed in blue, the other five dots in red (in a written text, usually four dots of a nine dot asterisk and connecting lines are black, and the over five dots are red).

The church definitely requires further careful study. Its discovery again highlights the issue of the region between ^cAddigrat and Däbrä Dammo which appears important as the route along which cultural influences spread into the interior part of the country, and the area where important historical events took place.

11. Harennät Maryam Gäbäzäyti

The church of Harennät (Harännät, Harännet) Maryam Gäbäzäyti is located a few km eastward from the church of Bet Hawaryat (s. Report II), but is difficult to access. The church stands on a hill, overlooking a riverbed; ^cAddigrat can be seen far away. Until late 1970s, Harennät Maryam had one more church located in the vicinity under its administration, Täklä Haymanot ^cAddigodina. Both churches are rectangular, built in the traditional Təgrayan style; the former being somewhat older, the latter being quite recent structure. Täklä Haymanot ^cAddigodina does not possess any significant manuscript collection, but is located in a picturesque gorge, covered with thick forest. A *şäbäl*-source is located nearby, falling down from the cliff. The source is always attended by many people, especially women seeking for cure from infertility or other diseases. As in other places, while approaching the holy water source, the visitors are obliged to take off shoes³⁹. Close to the waterfall, there are ruins of a small rectangular building, which was said to have been the "first church of Täklä Haymanot"⁴⁰, built in the Gondärine time. The church was later moved downwards, to a more accessible place.




Fig. 45 Harennät Maryam, Four Gospel book, the beginning of St. Matthew

Local tradition claims that the church of Harennät Maryam Gäbäzäyti was founded in the time of King Säl^cadoba; later, *däğğazmač* Säbagadis re-established the church and donated g^{w} *alt*-lands. The collection of church turned out to be extensive and heterogeneous, with a number of interesting manuscripts. Particularly interesting is an early 16th-cent. Four Gospels manuscript, still complete, though with disintegrated binding and heavily damaged by rodents⁴¹.

³⁹ Electric cables with attached bulbs were hanging between the trees; we were told that the faithful spend nights sleeping near the stream, and the electric light was used for the night veneration. There were improvised "curtains" – pieces of white cloth stretched between the trees – hiding the people who take *şäbäl*-bath from being seen from the outside.

⁴⁰ A kind of stone stand in the middle was said to have been the former *mänbärä tabot*.

⁴¹ The present condition of the book is probably the result of intervention of a traditional (not very skilled) binder, a type of repair that we elsewhere observed on old books. At some point, after the threads of the binding were broken and the front board got lost, each quire was reinforced by crudely

The book appears to be a *deluxe* codex, with 279 fols., finely painted arches of the Canon tables and miniatures of the Apostles and Evangelists (fig. 45). It is an early example of the Four Gospel manuscript which includes the so-called *Mäqdəmä wangel* (traditional introduction to the Four Gospels, fols. 1r-12v, with characteristic sub-sections)⁴². One of the *additiones*, a register of the church property of Harennät Maryam, written by an old hand, is dated to 7020 "year of Mercy" (1528 A.D.) and mentions ²*abunä* Täklä Näbiyat, possibly that of Gundä Gunde⁴³.

O Jain	<text></text>	инатичистичистичистичистичистичистичистичи
		ETHIO-SPARE

Fig. 46 Harennät Maryam, Dərsanä Mika⁹el



Fig. 47 Harennät Maryam, Mäshafä tomär

made parchment guards which were attached to the folds from the outside by means of leather strips led through slits in the folia. The leaves of the quires were thus kept together; however, as the quires were not properly bound anymore they got in disorder. Some got detached from the text block, and were found lying elsewhere in the sacristy.

⁴² Cp. Zurmond 1989, part I, 14, n. 14. The Ms. includes the statement on the stichometry of the Gospels (fol. 13rb) and the statement on the symbols of the Evangelists (fol. 13rb); followed by the "Synopsis of Classes" (fols. 13va-14ra); Letter of Eusebius to Carpianus (the *incipit* is decorated with an elaborated ornamental band; fols. 14ra-16rb), eight folia of the Canon tables (fols. 17r-21r, richly elaborated, but the last two unfinished); pictures of all 12 Apostles on the next three folia (fols. 22v-23v). Each of the Gospels is preceded, as usual, by the miniature of an Evangelist (with the exception of Luke).

⁴³ One Täklä Näbiyat is known as a 16th-cent. head of Gundä Gunde (d. 1554?).




Fig. 48 Harennät Maryam, collection of Marian texts

The church of Harennät possesses a few manuscripts which may represent the "average level" of the local manuscript production: the codices somewhat crudely manufactured, written with roughly looking, angular script, frequently without paying much attention to the ruling lines (fig. 46, *Dərsanä Mika²el*; fig. 47, *Mäṣḥafä tomär*, "The Book of Letter [that Fell from the Heaven]"). These books are not easy to date (18th-19th cent.?), but they can be easily distinguished (esp. paleographically) from a few manuscripts apparently reflecting much finer, late or post-Gondärine manuscript production tradition of approximately the same period (cp. fig. 48; illuminated collection of Marian texts).

12. Qəddəst Maryam Kudo Hawwəs [°]Addi Qiyahto

Located in the south-western (internal) part of Gulo Mäkäda, Qəddəst Maryam Kudo Hawwəs ^cAddi Qiyahto stands on a hill, overlooking the valley. The magnificent mount of Däbrä Ma^cso rises on its other side. The church of May Çäw (s. Report II) stands at the entrance of the valley. Local people were not able to say much about the history of the church: only that it had been a sanctuary before the coming of Christianity, and that the church was founded in the time of King Gäbrä Mäsqäl. The church is considered *däbr*, but has only two *tabot*s (Trinity, St. Mary).

Among the books, the church possesses a recent copy of the Miracles of Mary with infixed miniatures (fig. 49) originating from a much older (15th cent.?) book; a 16th cent. (?) manuscript of the *Gädlä hawaryat* (the apocryphal "Vitae of the Apostles", fig. 50); a finely written mid-18th-cent. collection of prayers (*Şälotat ?əntä säb?atu ?əlätat*, fig. 51); a few books whose age was difficult to define immediately, written in rough, angular script (like an 18th-cent. [?] copy of the *Mäṣhafä gənzät*, fig. 52; cp. above, Harennät Maryam Gäbäzäyti), which perhaps continues one of the northern local scribal traditions (that of Gulo Mäkada?) as opposed to the outer influences, first of those coming from the area of the Gondärine culture.



Fig. 49 Maryam ^cAddi Qiyahto, old miniatures in a recent Miracles of Mary



Fig. 50 Maryam ^cAddi Qiyahto, Gädlä hawaryat



Fig. 51 Maryam [°]Addi Qiyahto, Şälotat [°]əntä säb[°]atu [°]əlätat



Fig. 52 Maryam ^çAddi Qiyahto, Mäşhafä gənzät

Quoted bibliography

Conti Rossini 1909-10

C. Conti Rossini (ed., tr.), Documenta ad illustrandam historiam, I: Liber Axumae, Parisiis – Lipsiae 1909 (CSCO 54 [SAe 8]); repr. Louvain 1962 [SAe 24] [text]; II: Liber Axumae, Parisiis – Lipsiae 1910 (CSCO 58 [SAe 8]); repr. Louvain 1961 [SAe 27] [tr.].

EAE I-IV

S. Uhlig (ed.), Encyclopaedia Aethiopica. Vol. I: A-C, Wiesbaden 2003; Vol. II: D-Ha, Wiesbaden 2005; Vol. III: He-N, Wiesbaden 2007; Vol. IV: O-W, Wiesbaden 2010.

Kane 2000

T.L. Kane, Tigrigna-English Dictionary, Springfield, VA, 2000.

Kinefe-Rigb Zelleke 1975

Kinefe-Rigb Zelleke, "Bibliography of the Ethiopic Hagiographical Traditions", Journal of Ethiopian Studies 13-2 (1975), 57–102.

Pearce 1831

N. Pearce, The Life and Adventures of Nathaniel Pearce: Written by himself ..., 2 vols., London 1831.

Piovanelli 1994

P. Piovanelli, "Les aventures des apocryphes en Éthiopie", Apocrypha 4, 1993, 197-224.

Raineri 1998

O. Raineri, Atti di Banadlewos (1303–1400), Brepols 1998 (Patrologia Orientalis 48–1 [213]).

Sauter 1976

R. Sauter, "Églises rupestres du Tigré", Annales d'Éthiopie 9, 1976, 157-175.

Zuurmond 1989

R. Zuurmond, Novum Testamentum Aethiopice: the Synoptic Gospels, I: General Introduction, II: Edition of the Gospel of Mark, Stuttgart 1989 (Äthiopistische Forrschungen 27) Stuttgart: Franz Steiner.

Annex I. A Note on the Altars Found in the Rock-Church of Qata Maryam

(Emmanuel Fritsch)

Rather open in style, the sanctuary of the rock-church of Qəta Maryam features in the rock ceiling a small and shallow cupola under which the altar of modest size stands (fig. 53). These details point to the 14th century as timeframe for the church. The altar, as we see it today, is made of three different elements:

a) the original rock-altar (hardly visible on the picture);

b) because the original altar got cracks, it was eventually encased in a cement frame; c) an iron structure has been set up above the ancient altar: it is the modern altar, at which the liturgical services are celebrated once its doors are open and the altar-tablet is laid there.

Besides, another device attracts the eye, which looks like a wooden table (figs. 54, 55). It is also an altar, characterized as such by its dimensions and the rounded, flat shapes of the top of its four feet, adorning its angles. Its *mensa*, or table, is missing, and a net crafted of leather throngs makes an adequate lower level upon which a wooden paten is resting (now out of use because of its condition). It cannot be excluded that the *mensa* itself might also have been made of a leather throngs plated horizontally.

Across the altar, two pieces of short and wide boards are lying. Their heads look like the decoration of altar angles. Their ends are worn, possibly because they were ensconced in the ground, carrying the altar. Obviously, these pieces need to be examined more closely, to determine their actual purpose. Now, they serve for carrying the wooden tray of the ^cawäd (meant to carry the Eucharist at the time of the distribution of the Holy Communion to the faithful), placed above them as a secondary table which is proper to be used for the purification of the sacred vessels.

In view of the presence of the ancient rock-altar, the second and (third) altars are in a secondary position. It may be possible to determine whether another rock-altar could have been a real possibility or not (according to the physical configuration of the rock and possibly attempts at chiseling one out). In fact, the two wooden altar(s) belong to an earlier type, which suggests that they have been brought in from some other place rather than were manufactured for this church, at the same time as the rock-altar was made or soon after.

To be complete and be used for the liturgy, especially the Eucharistic liturgy (the Mass), any of these altars needs to be completed with a consecrated altar-tablet (the *tabot*).







ETHIO-SPARE

Fig. 54

Fig. 55

Bibliography

Fritsch 2007

E. Fritsch – Michael Gervers, "Pastophoria *and Altars*: Interaction in Ethiopian Liturgy and Church Architecture", *Aethiopica* 10, 2007, 7-50.

Fritsch 2008

E. Fritsch, 'The Altar in the Ethiopian Church: History, Forms and Meanings', in: B.J. Groen – S.H. Teeples – S. Alexopoulos (eds.), *Inquiries into Eastern Christian Worship: Acts of the Second International Congress of the Society of Oriental Liturgy, Rome, 17 – 21 September 2008*, Leuven, 2009 (Eastern Christian Studies 10), 443–510.

Fritsch-Balicka 2010

E. Fritsch – E. Balicka-Witakowska, "Tabot: Mänbära tabot", in: EAE IV, 805b-07a.

Heldman 2010

M. Heldman, "Tabot, in: EAE IV, 802a-04a.



IMPRESSUM

Principal Investigator:

Dr. Denis Nosnitsin (nosnitsin@yahoo.com)

Researchers:

Dr. Stéphane Ancel Susanne Hummel, M.A. Magdalena Krzyżanowska, M.A. Vitagrazia Pisani, M.A.

Project seat:

Ethio-SPARE Hiob Ludolf Centre for Ethiopian Studies Universität Hamburg Alsterterrasse 1 20354 Hamburg

Web:

www1.uni-hamburg.de/ethiostudies/ETHIOSPARE



* * * * * * *

Asien-Afrika-Institut

